Borough Council of King's Lynn & West Norfolk

### Planning Committee Thursday, 16th November, 2023 at 9.30 am in the Assembly Room, Town Hall, Saturday Market Place, King's Lynn PE30 5DQ

#### Reports marked to follow on the Agenda and/or Supplementary Documents

1. **Presentation on Applications** (Pages 2 - 165)

A copy of the presentation is attached.

#### Contact

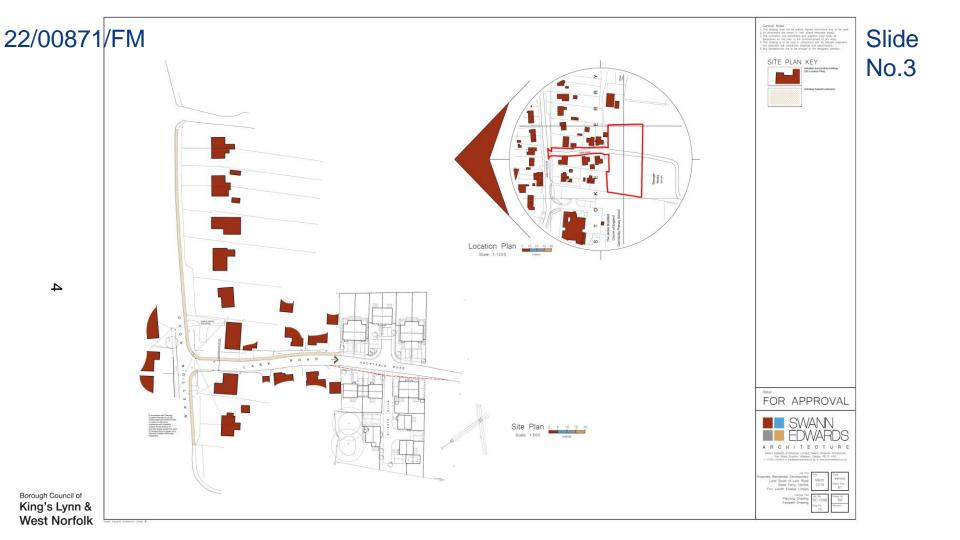
Democratic Services Borough Council of King's Lynn and West Norfolk King's Court Chapel Street King's Lynn Norfolk PE30 1EX Tel: 01553 616394 Email: democratic.services@west-norfolk.gov.uk

# Planning Committee 16 November



N





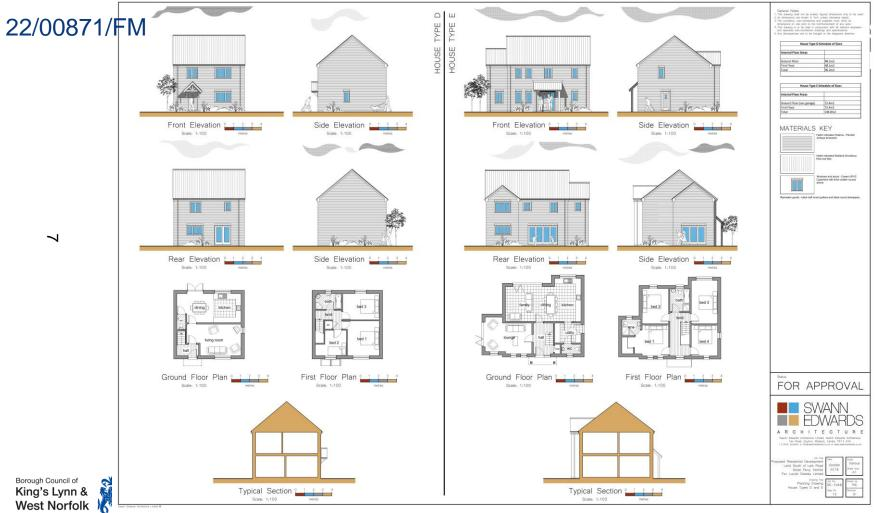




Slide

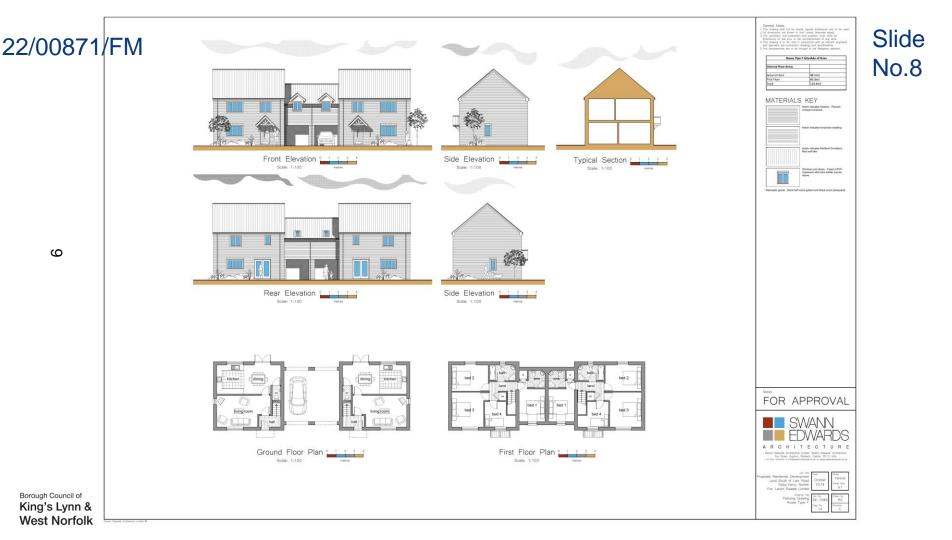
No.5

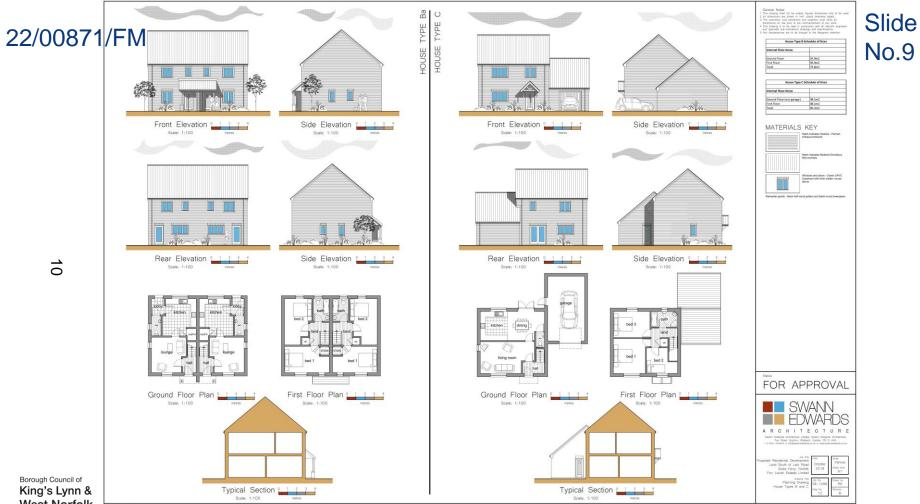
Borough Council of King's Lynn & West Norfolk



Slide No.6







West Norfolk













Borough Council of King's Lynn & West Norfolk

















North West boundary with neighbouring dwelling







View towards West boundary and trees to be retained

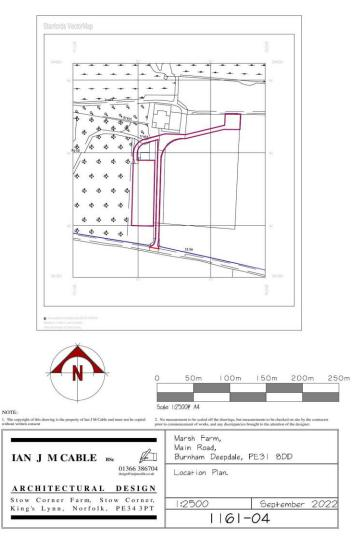






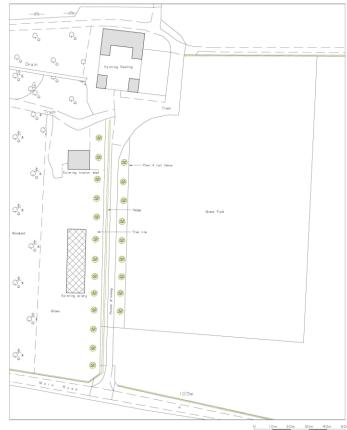


19



Slide No.19







0	10m 20m 30m 40m 5					
TTE: The copyright of this drawing is the property of has TW Cable and more not be copied 1. No.	ier 1500 if AS meansaments is the scaled off the data lags, but meansameness to be checked on all by the contractor meansameness of study, and an discrementic breach to be available of the induces.					
	Marsh Parm,					
IAN J M CABLE 18	Main Road, Burnham Deepdale, PE31 800					
01366 386704	Gite Plan as Existing.					
ARCHITECTURAL DESIGN						
Stow Corner Farm, Stow Corner, King's Lynn, Norfolk, PE34 3PT	1:500 Geptember 2023					
	1161-05					



Slide No.20

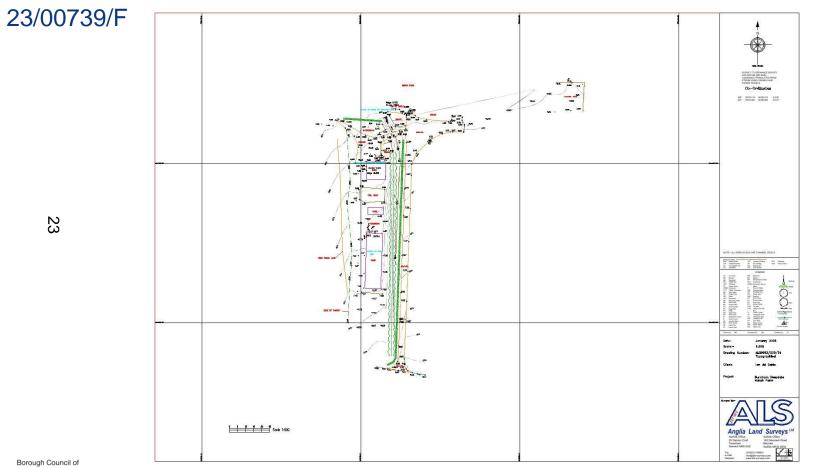








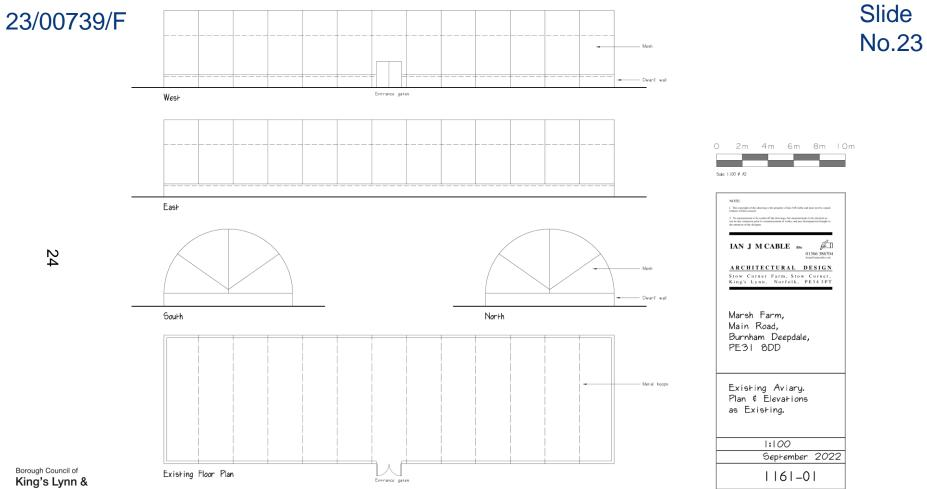
	10m	20m	30m	40m	5	
	_		_	_	-	
	cale 1/500 # 43					
TTE: The experight of this drawing is the property of law 230 Cable and most not be explosit.	No manufacture to be suited a	of the durings, but on	anaronom to be ched	of our dis by the scott	abor.	
set triftet cancers pr	in to commencement of works,		trought to the advance	of the designer.	_	
	Marsh Pa					
IAN J M CABLE 15 1	Main Roa Burnham	Deepdale.	PE3L N	20		
1741N J NI CADLE 16 PE-0					-	
ingettingenition of	Gite Plan as Proposed					
	1					
ARCHITECTURAL DESIGN					_	
Stow Corner Farm, Stow Corner,	1.500		Ocket			
ARCHITECTURAL DESIGN Stow Corner Farm, Stow Corner, King's Lynn, Norfolk, PE343PT	1:500	1161-		ier 202	3	



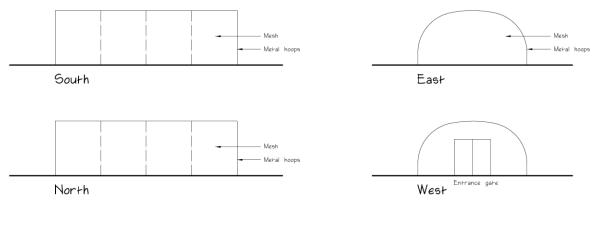
Slide

No.22

Borough Council of King's Lynn & West Norfolk




West Norfolk





Plan

Borough Council of King's Lynn & West Norfolk



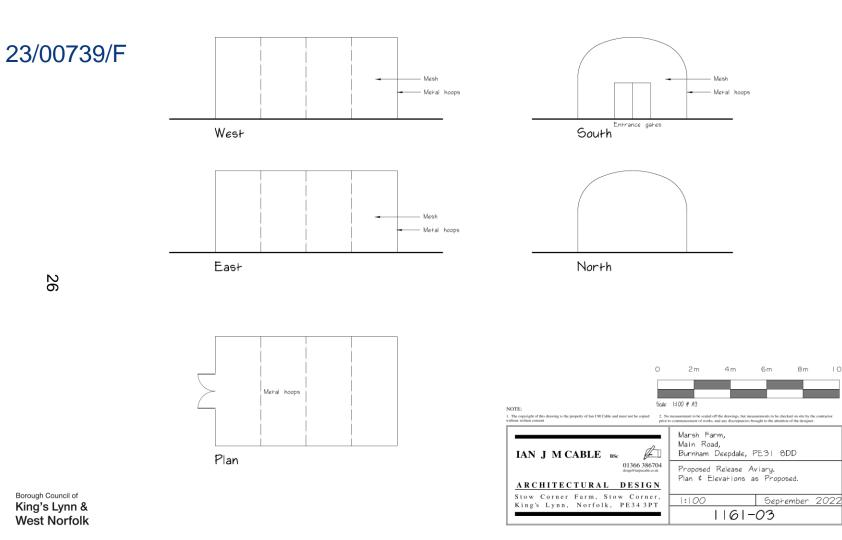
Slide

No.24

1. The copyright of this drawing is the property of Ian J M Cable and must not be copied without written consent

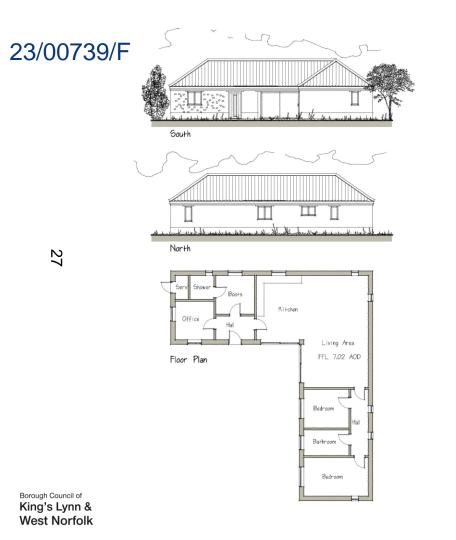
NOTE:





### Slide No.25

1 O m





West



NOTE: 1. The copyright of this drawing is the property of Eas J M Cable and must not be copied without written assumed.	0	2m	4m	6m	8m I Om	
<ol> <li>No measurement to be solid off the drawings, but measurements to be should on site by the contractor prior to contractorement of works, and any discrepancies brought to the attention of the designs.</li> </ol>	Scales	100 € A2				
IAN J M CABLE BSC III 01366 386704	Proposed Dwelling. Scheme Proposal.					
ARCHITECTURAL DESIGN Stow Corner Farm, Stow Corner, King's Lynn, Norfolk, PE34 3PT						
Marsh Farm,	1:100					
Main Road, Burnham Deepdale, PE31 8DD	October 2023					
	6 _06C				D6C	



20



Constant of the

Existing private access drive

23/00739/

Slide No.29

Existing tree line forming east boundary of site

23/00739/F

Slide No.30

Agricultural building to north of proposed bungalow

----

23/00739/F

Slide

No.31

403467 4261

Slide No.32

Agricultural building to north of proposed bungalow







Existing dwelling, marshes beyond

and a start

## 23/00739/F

37



iew towards proposed release aviaries

# Speaker Andrew Crean





# Deepdale Marsh Ruff Reinstatement Project

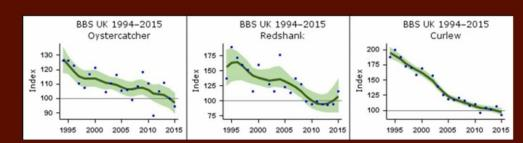
23/00739/F

Slide No.38



Andrew Crean Deepdale Marsh Burnham Deepdale

## 23/00739/F



- Original (2007) plan: creation of coastal fresh marshes (from cereal production) below now being replicated on the coast (Holkham, Thornham, Ken Hill)
- Current plan: re-establishment of breeding populations of rare waders
  - $\Rightarrow$  Breeding wading birds have faired particularly badly in the UK in recent decades
  - $\Rightarrow$  The Ruff was once a widespread in the UK but breeding is now a rare /sporadic.
  - $\Rightarrow$  The Ruff Project at Deepdale is unique, using stock imported from Germany
  - ⇒ Potential future plans with Black-tail Godwit, Curlew & Corncrake







#### 23/00739/F

#### **KEY POINTS**

- Unique internationally important conservation project.
- Follows on from long-term local investment and landscape recovery project.
- Backing and support of many organisations—local, regional and international.
- Privately funded nature conservation delivery project so therefore "novel" in terms of the local plan and needs your support.
- We employ 2 people locally already but now need on-site around the clock staff presence.





Thank you! Their Future is in our hands

#### Slide No.40





# Deepdale Marsh Ruff Reinstatement Project

23/00739/F

Slide No.41



Andrew Crean Deepdale Marsh Burnham Deepdale

# 23/01006/F













Views to the east of the site with part of the existing bungalow remaining







Borough Council of King's Lynn & West Norfolk















bungalow remaining









Views to the rear of the site with part of the existing bungalow remaining



















Views to the north of the site with part of the existing bungalow remaining and the neighbouring properties





Borough Council of King's Lynn & West Norfolk











Borough Council of King's Lynn & West Norfolk





Views of the site from the neighbouring property (north)







views of the river running adjacent to the site



58



Views of the site from Bailey Street bridge







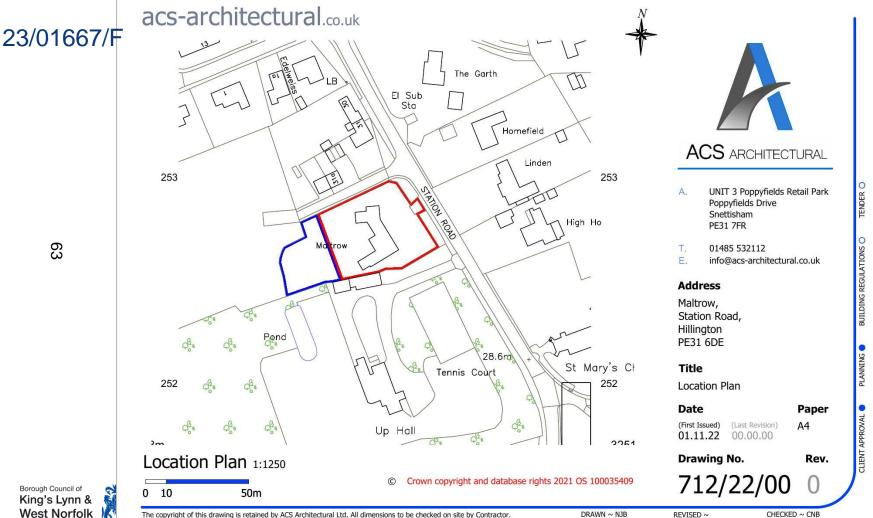


Views of the Castle Acre Castle

30

# 23/01667/F





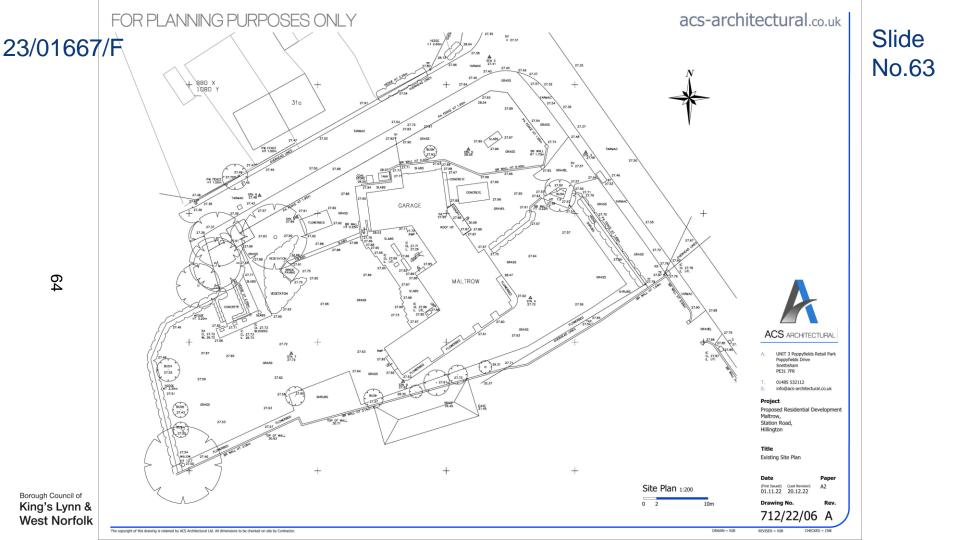
West Norfolk

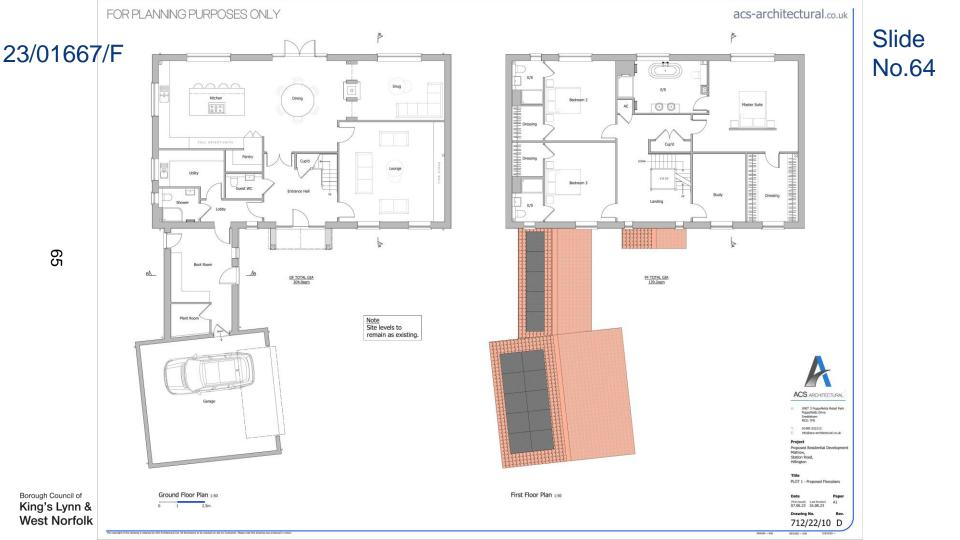
The copyright of this drawing is retained by ACS Architectural Ltd. All dimensions to be checked on site by Contractor.

DRAWN ~ NJB

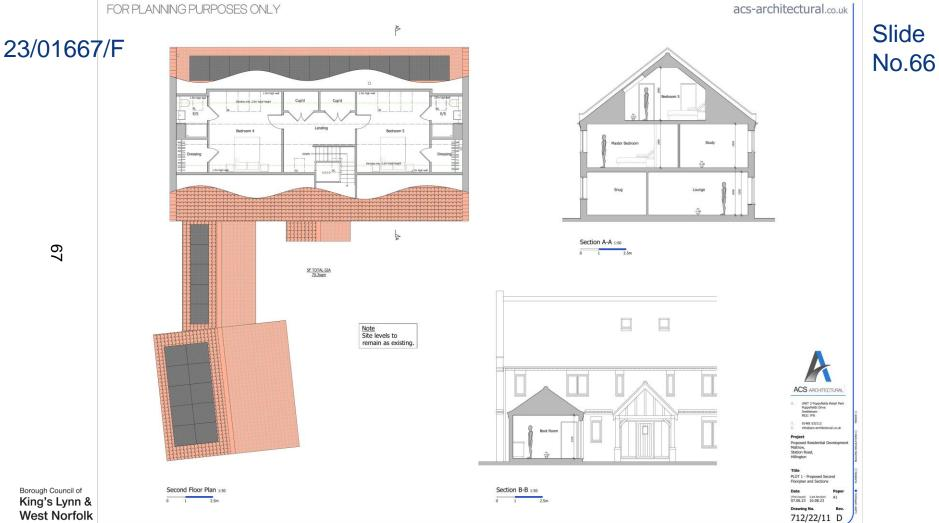
Slide

No.62









REVISED ~ NOR DRAWIN -- INSIS



The caparight of this drawing is retained by ACS Architectural 135. All dimensions to be checked on site by Contractor.

### 23/01667/F



## Slide No.68







Slide

No.69







Slide

No.70







# Views of the existing bungalow























23/01667/F



Slide

#### 23/01667/F



Slide No.79









## Screening from the north of the site





83



### Screening from the north of the site













No.84

Screening from the north of the site

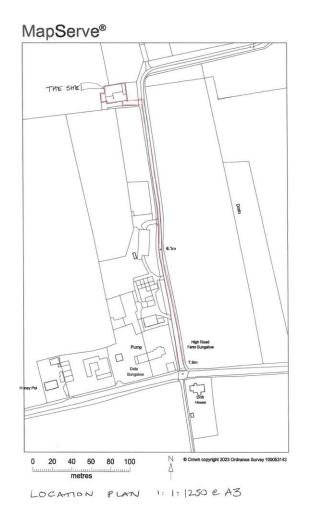








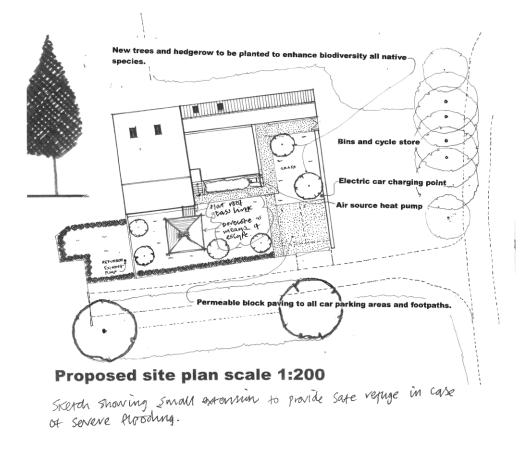
87



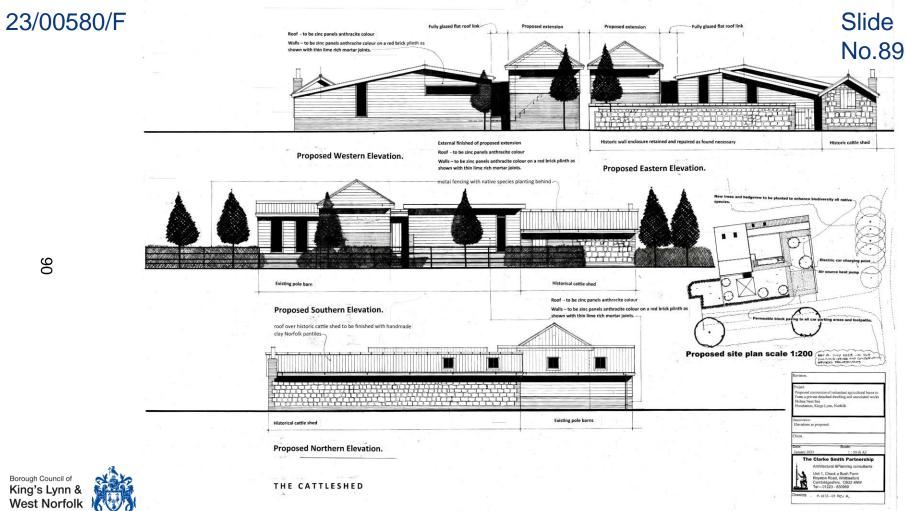


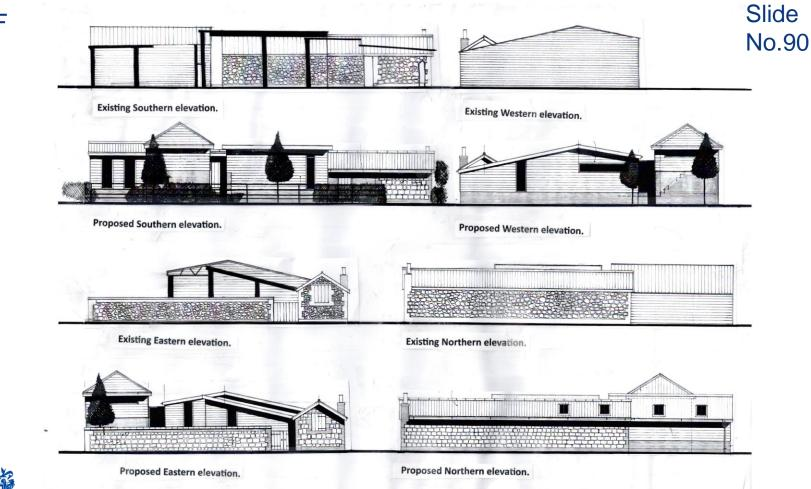


#### Slide No.88



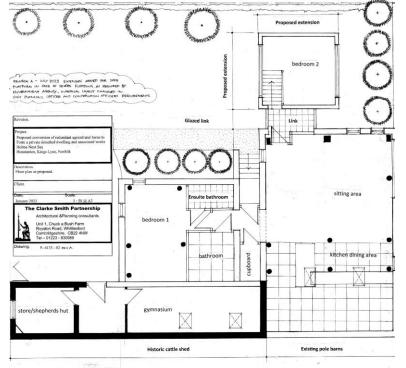






Borough Council of King's Lynn & West Norfolk

#### Slide No.91



#### THE CATTLESHED



Slide No.92

East boundary, chalk wall to be retained

õ

#### Slide No.93

East boundary, existing bothy visible, lean-to to be removed



#### Slide No.94

Pole barn with cattle shed chalk walls visible

MULLI DEUXOR

#### Slide No.95





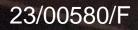


90

#### Slide No.98

MIN

Internal view, wall to be retained, with new openings



Slide No.99

Internal view, facing towards open section of pole barn

and in street



#### Slide No.100

And I and

Existing pole barn, south elevation

10.0

## Slide No.101

Internal courtyard view

18 A

103

Slide No.102

Existing north wall

Internal view of bothy

Slide No.104

Access track to south

23/00580/F

Access track to north

580/F

Slide No.105

# Speaker Wendy Norman



# CS06 specifically requires that for permission to convert buildings in the countryside to residential use: 23/00580/F



1. "the existing building makes a positive contribution to the landscape" Slide This building clearly does not make a positive contribution to the AONB landscape No.107

#### 2. "a non-residential use is proven to be unviable"



The barns are currently being used for storage of agricultural materials. Other non-residential uses easily spring to mind – none have been considered

The accommodation to be provided is commensurate to the site's relationship to the settlement pattern"

The development is isolated in the countryside and has no relationship to the settlement pattern

4. "the building is easily accessible to existing housing, employment and services"

The building is 300m down an unmade track, more than 1km from the nearest villages and bus stops

#### HNTS5 requires development in the Countryside Zone to demonstrate a need clearly related to agricultural activities

This speculative residential development has no relationship with agricultural activities Biorough Council of King's Lynn & West Norfolk



## This is what tidal flooding in Holme looks like....

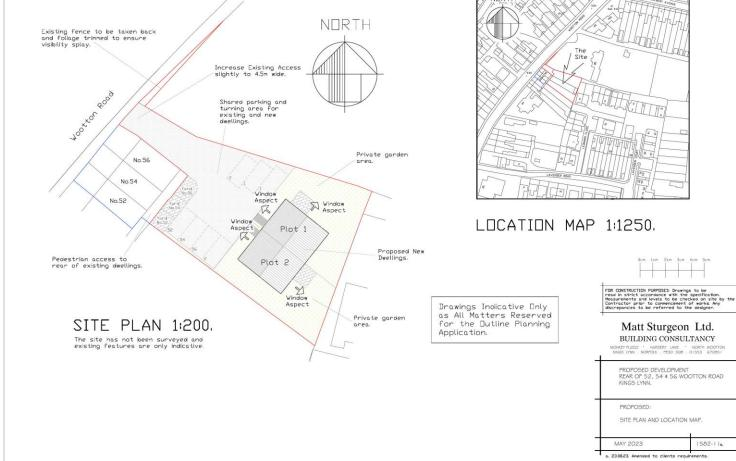


Asking Members to support unnecessary development in our Borough Council of **flood** risk areas is asking them to support this ... and most King's Lynn & likely worse! West Norfolk

# 23/01598/0



#### 23/01598/O



#### Slide No.110

Borough Council of King's Lynn & West Norfolk

a. 23.08.23. Anended to clients requirements.

3cm 4cm 5cm

1582-11a.





Slide

No.111

#### 23/01598/0



Slide

No.112





Views of the site access and parking









Slide

No.115













23/01194/F and 23/01195/LB



120



 DRAWING SCALE REFERENCE (m)

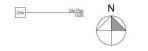
 0
 2
 6
 8

 100000
 1
 2
 4
 6

 100000
 1
 2
 3
 4

 100000
 1
 2
 3
 4




















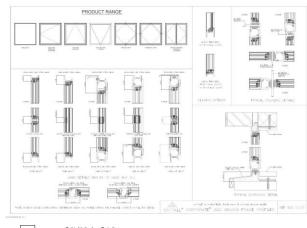
CHA 3D Visualisation 1



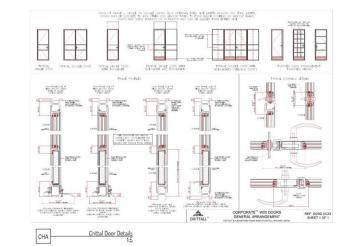
CHA 3D Visualisation 2













DRAWING SCALE REFERENCE (m)

1100 scale

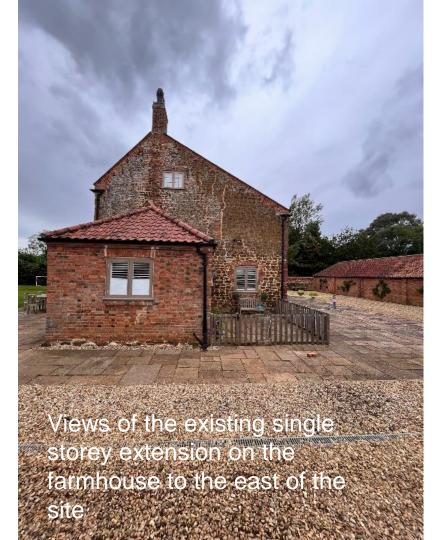
 Slide

No.125

Borough Council of King's Lynn & West Norfolk

126





#### Slide No.126

Slide No.127

Views of the rear southern elevation

Slide No.128

Views of the west elevation of the outbuilding









Slide No.132

133

10-

More views of site









Views of the west of the site

Slide

No.135









2.

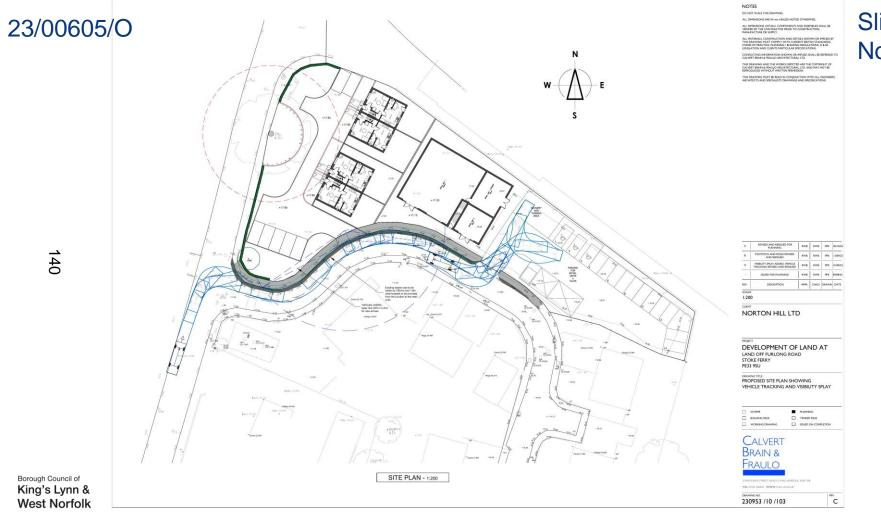
Views from the road



# 23/00605/0







#### Slide No.139

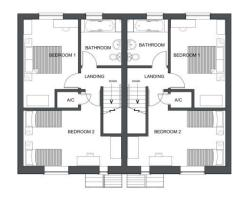


King's Lynn & West Norfolk

# 23/00605/0



GROUND FLOOR PLAN OF SEMI DETACHED COTTAGES - 1:50



FIRST FLOOR PLAN OF SEMI DETACHED COTTAGES - 1:50

#### NOTES DO NOT SCALE THE DRAWING

ALL DIMENSIONS ARE IN YHI UNLESS NOTED OTHERWISE.

ALL DIMENSIONS, DETAILS, COMPONENTS AND ASSEMBLIES SHALL BE VERIFIED BY THE CONTRACTOR PROR TO CONSTRUCTION, MANUFACTURE OR SUPPLY. ALL HATERIALS, CONSTRUCTION AND DETAILS INFORM OR IMPLIED BY THIS DRAWING MUST COMPLY WITH CLIRKENT BRITISH STANDARDS, CODIS OF IPACTICE, HANNING / BUILDING, REGLATIONE, H & SE LEGRATION AND CLIENTS TRATTICLAR SPECIFICATIONS. Slide

No.141

INFUCTING INFORMATION SHOWN OR IMPLIED SHALL BE REFERRED TO LVERT BRAIN & FRAULO ANDHITECTURAL LTD.


THIS DRAWING AND THE WORKS DEPICTED ARE THE COPRIGHT OF CAVERT BRAIN & PRAULO ARCHITECTURAL LTD. AND HAT NOT BE REPRODUCED WITHOUT WRITTEN PROFESSON.

THIS DRAWING PLIST BE READ IN CONJUNCTION WITH ALL ENGINEERS, ARCHTECTS AND SPECIALISTS DRAWINGS AND SPECIFICATIONS.



STREET SCENE FROM FURLONG ROAD - 1:100 WITH RETAIL UNIT IN RED & WITHOUT BOUNDARY WALL AND FENCES

STREET SCENE FROM FURLONG ROAD - 1:100 WITHOUT BOUNDARY WALL AND FENCES



FRONT ELEVATION OF SEMI DETACHED COTTAGES - 1:100

CLEN	, DRTON HILL LTE				
1:50	, I:100				
NEV.	DESCRIPTION	APPR.	040	DRAWN	DATE
•	RIKST ISSUE	898	8388	PPK	(8972)
Α.	RESSUED FOR PLANNING	Rivell.	EVE	PPK	20/07/23
	ISSUED FOR DISCUSSION	RINE	RWE	PPK	30/08/23
c	GJF PLAN OF COTTAGES REVISED AND RESISTED	RAS	RIVE	PPK	33/08/23

PROJECT DEVELOPMENT OF LAND AT LAND OFF FURLONG ROAD STOKE FERRY PE33 9SU

PROPOSED FLOOR PLANS AND ELEVATIONS OF COTTAGES

PLANNING SCHEME BURLINING MEGS TENDER SS.E ISSUED ON COMPLETION



TEL 01512 766331 WWW C-S-F-A-COLIK DRAWING NO.

230953 /10 /101

I REV

С





Slide

No.143

144




Slide No.144







Application site on Indigo Road












Speaker Trudy Mann

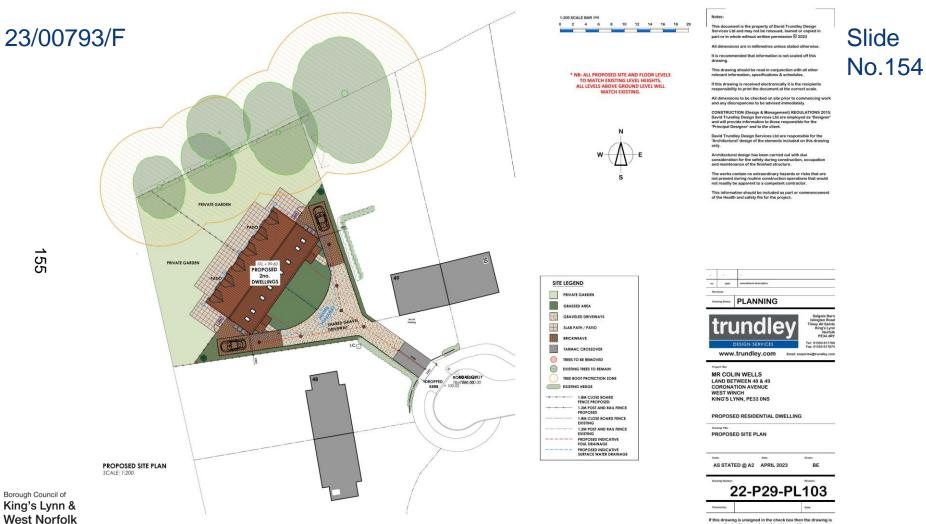






## 23/00793/F





King's Lynn &

an unauthorised issue and should not be used for any purposes

### 23/00793/F

156

Borough Council of

King's Lynn &

West Norfolk











PROPOSED SIDE ELEVATION SCALE: 1:100



PROPOSED REAR ELEVATION SCALE: 1:100



PROPOSED TYPICAL SECTION SCALE 1:700


FINISHES SCHEDULE

OF THES THE CING BROX IBC

SUTTERS AND RAINWATER PLPES: TBC

SORTS AND PASCIAS COLOUR: TBC

INC DOORS & WINDOWS COLOUR TRO



#### Notes This document is the property of David Trunkley Design Services Ltd and may not be reissued, leaned or copied in part or in whole without written permission $\widehat{\mathbb{O}}$ 2023

All dimensions are in millimetres unless stated otherwise. It is recommended that information is not scaled off this

This drawing should be read in conjunction with all other relevant information, specifications & schedules.

If this drawing is received electronically it is the recipients responsibility to print the document at the correct scale.

All dimensions to be checked on site prior to commen and any discrepancies to be advised immediately.

CONSTRUCTION (Design & Management) REGULATIONS 2016. Dasks Trundley Design Services LDd are employed as 'Designer' and will provide information to those responsible for the 'Principal Designer' and to the client.

David Trundley Design Services Ltd are responsible for the 'Architectural' design of the elements included on this drawing

Architectural design has been carried out with due consideration for the safety during construction, occupate and maintenance of the finished structure.

This information should be included as part or com of the Health and safety file for the project.

1:200 SCALE BAR (m)

A 20.44,2625 NTELEPONT UNDERED to data encodered intercepter



MR COLIN WELLS

WEST WINCH KING'S LYNN, PE33 ONS

Slide No.155

The works contain no extraordinary hazards or risks that are not present during routine construction operations that would not readily be apparent to a competent contractor.

150 SCALE BAR (m) 0 05 10 15 20 25 30 35 40 45 50 

1:100 SCALE BAR (m) 0 1 2 3 4 5 6 7 8 9 10

0 2 4 6 8 10 12 14 16 18 20

\* NB: ALL PROPOSED SITE AND FLOOR LEVELS TO MATCH EXISTING LEVEL HEIGHTS. ALL LEVELS ABOVE GROUND LEVEL WILL MATCH EXISTING.

PROPOSED INDICATIVE FOUL WATER DRAINAGE TO CONNECT TO EXISTING FOUL DRAINAGE SYSTEM

PROPOSED INDICATIVE SOAKAWAY LOCATION TO BE DESIGNED BY SPECIALIST

------ PLANNING



LAND BETWEEN 48 & 49 CORONATION AVENUE

PROPOSED RESIDENTIAL DWELLING

PROPOSED PLANS & ELEVATIONS

AS STATED @ A1 APRIL 2023 22-P29-PL102A

If this drawing is unsigned in the check box then the drawing is an unsufficient issue and should not be used for any purposes











Slide No.157

## 23/00793/F



**WINNA** 



Borough Council of King's Lynn & West Norfolk Looking across application site to the north.

ACARCACE.

10093





160

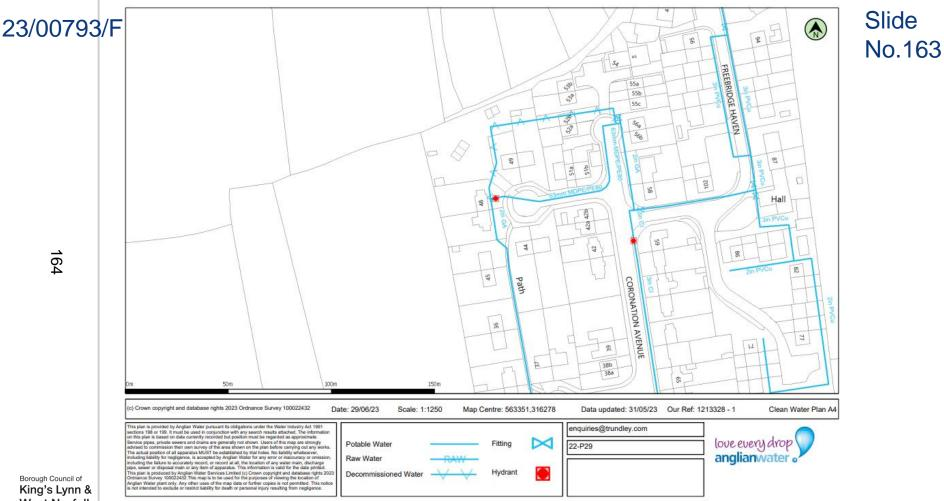
Borough Council of King's Lynn & West Norfolk Looking across application site to the northwest, with existing garages.



Slide No.160







West Norfolk

# End of Presentation

